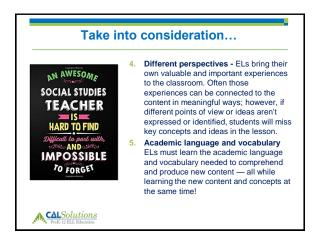
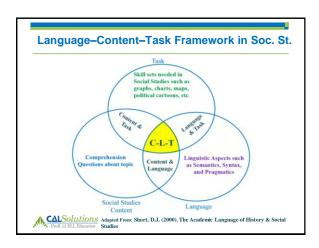
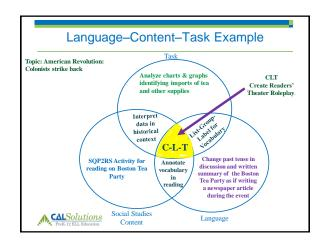
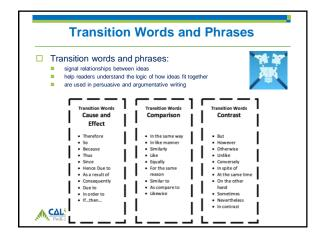


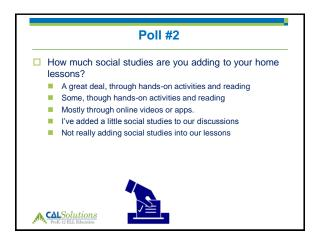
Take into consideration... Difficulty learning from Difficulty learning from textbooks. In social studies lectures. Some ELs find it texts, facts and details are difficult to understand often condensed and different teachers' accents authors often omit the type and pronunciations. Others of concrete or anecdotal may have lived in the U.S. detail that can help ELs too short a time to have relate to unfamiliar concepts developed sufficient from their own experiences. listening skills. Social Textbooks often contain a Studies vocabulary plays high concentration of new various roles depending on and complex vocabulary or the context. Using words sophisticated sentence from idioms, political structure cartoons, or vernacular to the academic style is tricky. CALSolutions














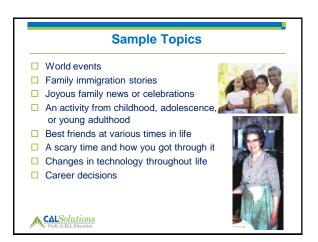





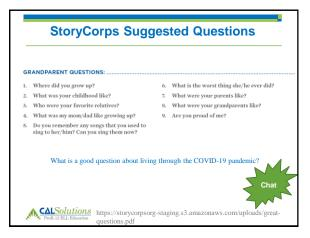





Oral History Using Apps Have students select a family member to interview as well as a time period/topic. Have students research the time period/topic and write 7-12 questions, depending on their grade levels. Have students or the interviewee share artifacts and pictures to amplify the discussion. Have students interview their family members via phone, conference platforms or other apps. Mini-lessons may include: Selecting sources about the time period/topic. Developing open-ended questions. Asking follow-up questions.











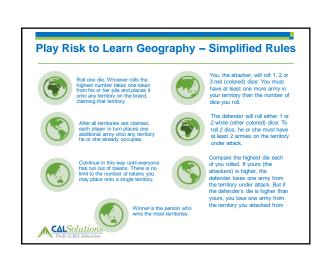





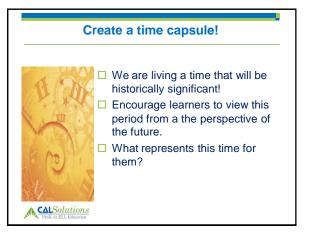




Play Risk to Learn Geography - Simplified Rules Materials Table top map of your choice Player tokens of different colors representing army troops If 2 are playing, each gets 50 troops Tokens can be any available. If 3 are playing, each gets 35 troops materials: game board pieces. dried beans, Lego® pieces, bingo chips, jacks, clay balls or shapes, If 4 are playing, each gets 30 troops If 5 are playing, each gets 25 troops colored card stock. Anything to Set of cards naming each continent, country, or territory depicted on the map. If you are including waterways, you might want to add tokens for navel vessels and cards depicting the waterways. 5 dice – 3 of one color (i.e. red) 2 of a different color (i.e. white) <u>CALSolutions</u>




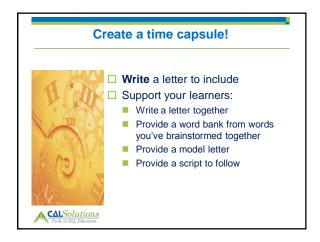




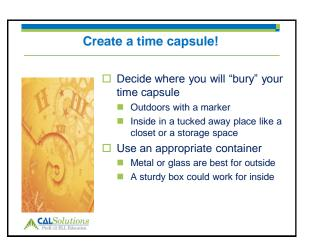












Create a time capsule! Reflect on experience with a multi-media presentation: Flipgrid video Google slide presentation

<u>CΔLSolutions</u>

Listing of Resources ■ Mr. Donn Social Studies Google Lit Trips Website https://www.GoogleLitTrips.org https://www.mrdonn.org/ Facing History and Ourselves (Journaling during the Geography games pandemic): https://www.littlepassports.com https://www.facinghistory.org/ed /blog/educational/6-geographyucator-resources/currentgames-make-learning-fun/ events/student-journaling-■ Nearpod: https://nearpod.com during-coronavirus-pandemic ■ National Geographic: http://www.nationalgeographic. org/education/studentexperiences/explorerclassroom/sessions/ <u>CΔLSolutions</u>









